

"The Bold and the Wet" | Oil on mahogany panel c. 1995 | WILLARD BOND | Fellow Emeritus, American Society of Marine Artists

Skippers' Meeting JUNE 15, 2023

Skipper's Meeting Agenda

Welcome	Neil Redburn
Roll Call	Susan Mead
Notes from RC	Mary Pierce
Start	Bill Moonan
Finish	Neil Redburn
Compliance	Neil Redburn
Protests	Mary Pierce
Activities in Bermuda	Neil Redburn
Gulf Stream	Dr. Frank Bohlen
Weather	Dr. Ken McKinley
Questions	
Close	Neil Redburn



Welcome Neil Redburn Executive Director

MARION BERMUDA



ROLL CALL Susan Mead





Reminders from the NoR and SI's Mary Pierce Race Operations

- Launches
- How to communicate with RC
- Hazards south of Martha's Vineyard
- Withdrawal procedures
- Offshore Communications
 - Shoreside contact



Launches tomorrow morning

- Two (or three) launches running 0700
- Assemble your whole team to go together
- Get into North or South line
- Allow extra time



How to communicate with the RC

- See Sailing Instructions
 - ► #8 The Start
 - # 12 The Finish
 - # 18 -Communication Procedures
- All RC's on VHF Channel 72



Coast Guard Notice Wind Farm Construction Vessels

- South Fork and/or Vineyard Wind Safety Zones
- Guidance is to stay more than 500 meters from them.
- ▶ They monitor Channels 13 and 16.
- Don't hesitate to call them



Withdrawal Procedures

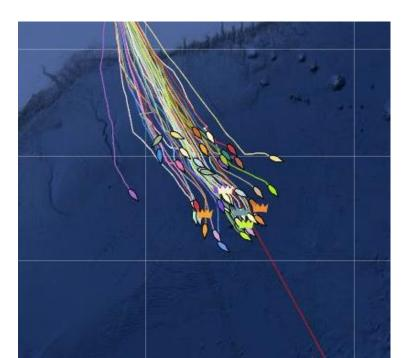
- Sailing Instruction #17
 - Contact Starting Line Committee if available
 - Telephone Offshore Communications
 - Contact Bermuda Radio VHF Ch 27 or 4125 KHz



Offshore Communications

- Sailing Instruction #18
- Shoreside contact
- Yellow Brick





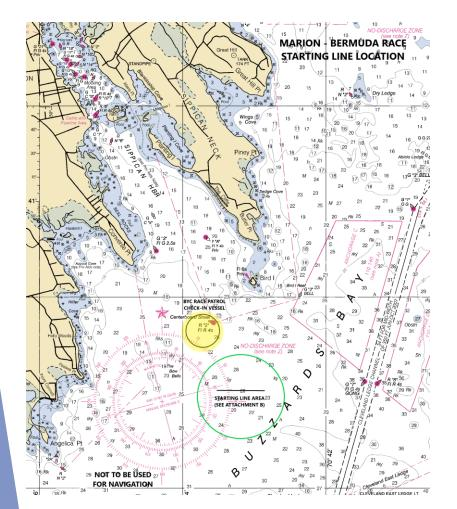
Start Line and Starting Sequence Bill Moonan Race Start/Patrol

Check in boat
Starting Area
Starting Sequence



Check In

See Sailing Instruction #7 and Attachment B






M/V Cirrus


Starting Area

- See Sailing Instruction #8
- Starting area marked by yellow tetrahedrons
- Starting line between
 - Orange cylinder (with a Pin Boat "Gunsmoke" outside)
 - Orange flag on "Commodores"





Starting Sequence - See SI #8



Code Flag F **Founder's Division Class flags** Within 5 minutes of the first Class C warningvacate the starting Class B area. Class A Code Flag G Performance Class flag for Sail Class **Training Vessel**

Welcome to Bermuda!! Neil Redburn, Executive Director

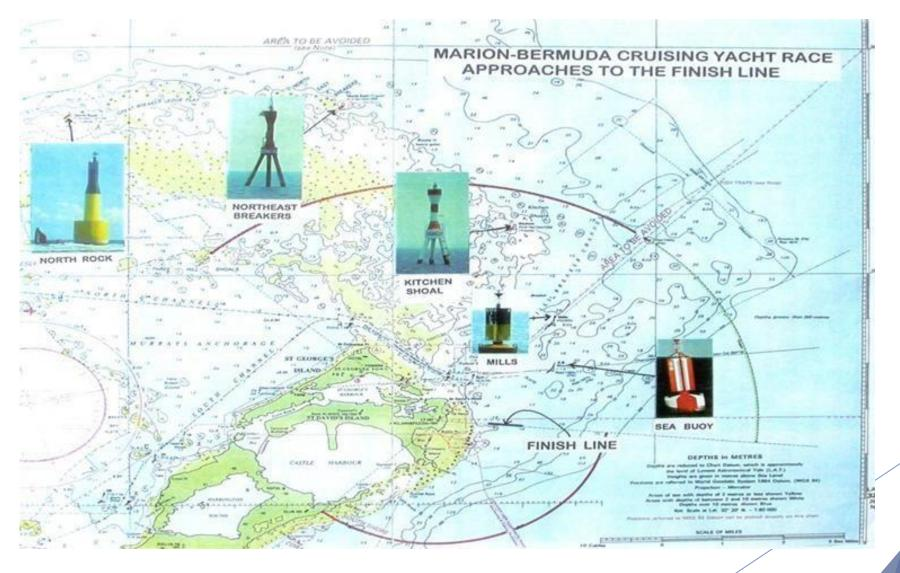
- Approaches to Bermuda
- Finish Line Procedures
- Immigration & Customs
- Special Considerations



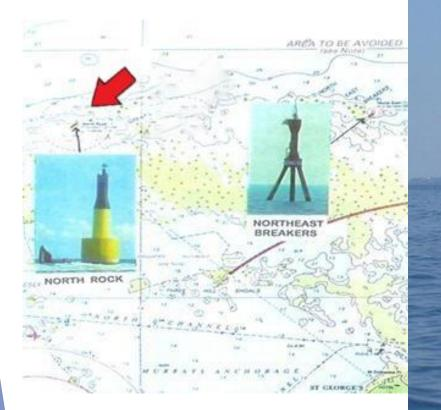
Approaches to Bermuda



Approaches to Bermuda



North Rock Beacon 32° 28.5'N 64° 46.1'W



Group flash white (4) every 20 seconds

70 foot G.R.P. tower. Black over Yellow (North Cardinal Mark.) Radar reflector.

The words "NORTH ROCK" in white letters on a black background near the top of the tower. Visible 12 miles The Navigator's view of the Reefs to seaward of North Rock

North East Breaker Beacon 32° 28.7'N 64° 41'W



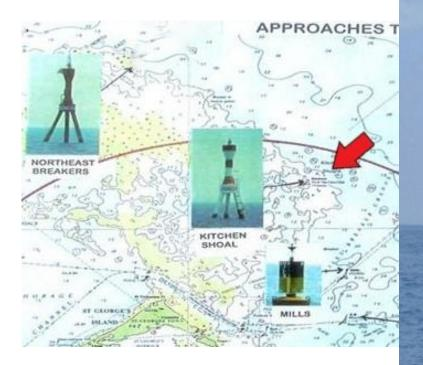
Flash white every 2 1/2 seconds

Red G.R.P tower on a red concrete tripod base Height 45 ft. Visible 12 miles

NORTHEAST in red letters on a white background at the base of the tower.

Radar reflector RACON "N"


Kitchen Shoal Beacon 32° 26.1'N 64° 37.6'W



Group flash white (3) every 15 seconds.

Red and white horizontal striped G.R.P. tower on a concrete tripod (Eastern Cardinal Mark.) Height 45ft. Visible 12 miles The word "KITCHEN" in red letters on a white background at the base of the tower. Radar reflector

Mills Breaker Buoy 32°23.9'N 64°36.9'W



Very quick flash white (3) every 5 seconds.

Eastern cardinal mark. Coloured black with a single broad horizontal yellow band. Topmark - 2 black cones, one above the other base to base. The word "MILLS" in black on yellow background

Sea Buoy 32° 22.9'N 64° 37.1'W



White flashing Morse "A" (.-) every 6 seconds

Pillar Buoy and is a safe water mark with red and white vertical stripes with the letters "S.B." in white on the side. It has a red ball top mark.



The Finish


St. David's Lighthouse

72 foot white tower with middle red band,2 White flashes every 20 sec, visible 20 milesFixed red and green lights lower

Finish Line Procedures

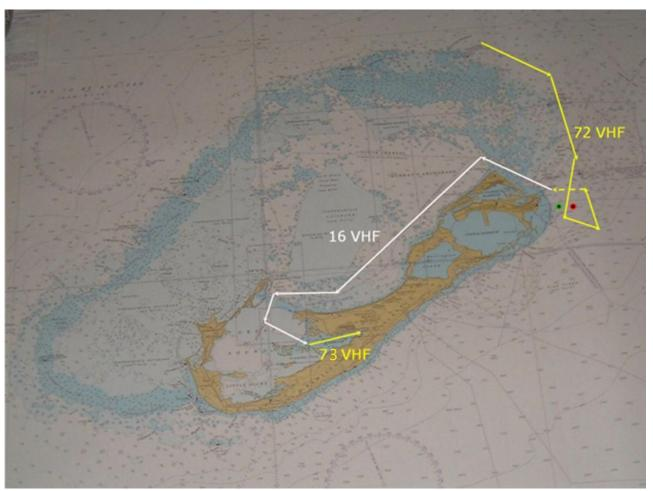


Buoys near the Finish Line



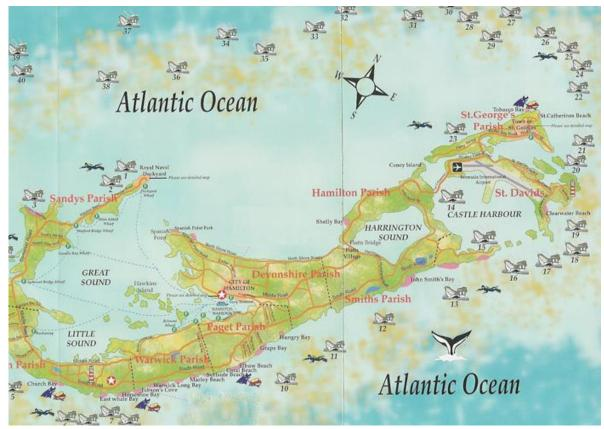
- Buoy closest to shore
 - ► Flashing green 1/second
 - ► 32° 21.75'N
 - 064° 38.09W
- Buoy furthest from shore
 - ► Flashing white 1/second
 - ► 32 ° 21.72′N
 - 064 ° 37.55W
 - Neither buoy may be on the line

Radio channels in Bermuda



If you arrive at night....


Don't join our wrecks!





Docking Procedures

As you enter Hamilton Harbour, contact the R.H.A.D.C. Dockmaster on VHF 73



Bermuda Immigration and Customs

AND THE PERSON CAPTURE IN BLACK OF BLIE PR. OF	
RET NAME	MILLI MIN. MN
Selection of Education and Conference of Con	A CHESS
5. ON U.L. STREECOURTH	NUMBER OF TAXABLE
CONCEASE OF THE R. L.	
THE 2 HE PROPERTY MANUAL	parter of H parts and part
THEFT NUMBER OF THEFT AT LODGED COMP	
TTY OF PARTICIPATION	GENERE (PROVINCE)
P-MORIAL COMP.	chatter .
LM LA	
THE COUNT OF A DAMAGE AND AND A DAMAGE AND	
	A DECK DECK DECK
THE PARTY AND A CONTRACT ADDRESS. AND	
TT MARGIN	DIVITE PROVINE
19/190814-0000 101000 101000	CONTRO .
INCOME DESCRIPTION OF TAXABLE PARTY.	- Darinal Scheller
R AD Had been	
Cross-Brig	NUMBER OF TRANSPORT
15ter Wated	
a same Vacator . In State of Female Stations. 11: State	Contractioners Dist.
A free frances and an internal formers	Yes No.
	Free-start Day 1 Titut in Mana

					De
					Before a
8 ar	🗧 🤨 Bermuda	Customs	Clearance	1	1ª
CLEARANCE: MIROUND C	Олтвоино 🔾	SIGHTING ON		IN REF.	_
VESSEL NAVE	Rec	STRATION #		_	
Ownerc					
ADDRESS			_	_	
		201001	1.25	2	
DATE AND TIME OF ARREVAL	AT	Hins Intren			
PORT OF ARRIVAL			DH		
PREVIOUS PORT/COUNTRY	ND	CT PORT /COUNTR	tv	_	
VEBBEL VALUE \$	SPECIAL EQU	IPMENT ON BOAR	10	_	
TYPE OF VESSEL	Countri	OF REGISTRATIO	W		
Houe Pont	Huu	MATERIAL/COLO	R		
YEAR BUILT GRO	SS TONNAGE	How	MANY MASTS?		
VESSELS TOTAL LENGTH	nj	METERS WOTH	т.Лиетеля		
MAIN ENGINE HOW MANY?				P	
mani Granni Chan mani i _		Passenger L			
Family Name	First Name	Date of Birth	Manter	Nationality	Pasaport
Paring Harris	FIRETRATIO	DD/MW/AA	Crew (C) Passenger (P)	1.	- mapert
1.			a man day in h		
κ.					
				1.00	
t,					
8.					
Do you have any animals on bo Do you have weapons on board		f yes, provide de	tala as follows:	Bond Tag #	
Type (s.g. pistol)	Manufacturer	Serial No	a. Calbr	e and Quantity	/ Ammunition
					4
I hereby declare that all informa	tion and particulars supp	lied on this form	ure true and corr	rect	K
					14
Srineo:		040	ASTER) DIKTE:		

	BERMUD	٨	
	SCHEDULE /	١.	
ecla	ration o	f	Health
direct by m	maders of third arriving b	-	porte sumide of Bierres(ki)
anneerin	rg questions please to	ad i	nutructions overleaf

From	
Master's No	ime
	Dated
	Crew

ANSWER YES OR NO

PECIALISM

any case or suspected case of plague, cholera, yellow fever or typhus

ongst the rats or mice on board during the voyage*, or has there been an

oyage* otherwise than as a result of accident? Give particulars in Schedule

he voyage * any case of illness which you suspect to be of an infectious

ve particulars in Schedule

hould regard the following symptoms as ground for suspecting the existence instruction or persisting for several days, or attended with glandular swelling; thout fever, severe diarrhea with symptoms of collapse; jaundice

cord which may lead to infection or the spread of infectious disease? I answers to the questions given in this Declaration of Health (including the knowledge and belief.

US Government Requires....



- If you haven't already done so, download the CBP ROAM app today.
- Its free and allows you to check back in via phone.

Compliance

- See Sailing Instruction #14
- Form was handed out at on site registration and is on the website

- Certificate of Compliance
- Marion Bermuda Cruising Yacht Race, 2019

• 1. Yacht: ______ Sail No.: ______ Skipper:

- You must complete this Certificate and file it with the RHADC Duty Desk in accordance with the time limits described in the Sailing Instructions. Failure to do so may result in a scoring time penalty or disqualification. Use additional sheets as necessary. Your Certificate may not be handed in to any other person or location. Please ensure you receive back Section 8 of this form (page 3) dated, timed and officially stamped by the RHADC Duty Desk. In the event of a challenge it will be your proof that you handed in your Certificate as required. The skipper or navigator or designee with skipper's authority, should be available to be present for a Compliance Inspection of your yacht, for up to 48 hours following completion of the race. Please give complete contact details in Bermuda for Skipper and/or Navigator, on the form in item "2" below.
- Our yacht has:
 □ Finished (Proceed to Section 2, below)
 □ Withdrawn (Proceed to Section 7 on second sheet)
- 2. Our finish time: Date ______ Time: (Specify ADT or EDT)
 ______ Bermuda location of our yacht
 _____ Bermuda Contact
 _____ Phone_____
- 3. We certify that we have complied with all the following requirements:

 MBCYR Safety Requirements

 Entry Form Requirements

 Notice of Race Requirements

 Sailing Instructions

 All Amendments and Advisories to the above
- 4. Please explain any exceptions to section 3 that occurred on board your yacht: (celestially navigated yachts please see NOR Attachment A paragraphs 7 and 8)

5. Please report any exceptions to section 3 by other yachts that you have observed:

Protests and Requests for Redress Mary Pierce for Elspeth Weisberg, Past Commodore RHADC, chair of the Protest Committee

See Sailing Instruction # 15

And finally...



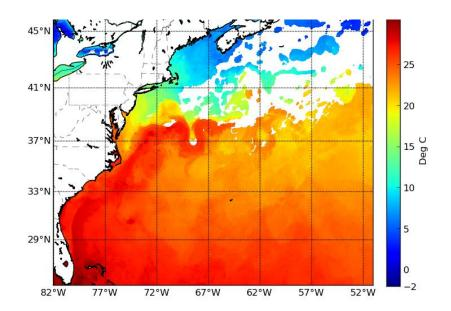
We look forward to welcoming you all to Bermuda and the R.H. A. D. C.

BERMUDA

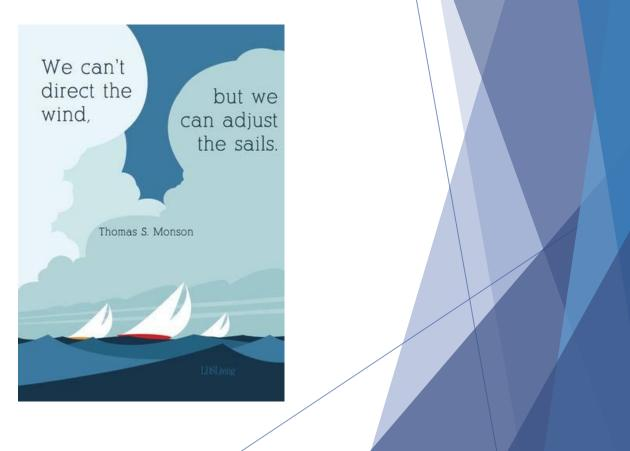
GoToBermuda.com

Gulf Stream and Weather Briefings

Dr Frank Bohlen



Ken McKinley



Closing Remarks Neil Redburn

> Fair Winds Safe Travels

